

Significant Gold Intersected at Comet Project

Project area greatly expanded through acquisition

Highlights

- First phase RC drilling program returns highly significant gold results at Comet Gold Project, Cue, Western Australia.
- Assays confirm high-grade, shallow and open gold mineralisation at the Comet East Trend, with potential to define shallow gold resources amenable to open pit mining
- Significant drill results include:

•	20CORC002	9m @ 3.89 g/t gold from 34m
---	-----------	-----------------------------

- 20CORC003 6m @ 1.11 g/t gold from 30m
- 20CORC006 3m @ 2.23 g/t gold from 27m
- Following up historical results including⁽¹⁾ :

•	PRB305	4m @ 7.08 g/t gold from 27m
---	--------	-----------------------------

- PRC269 3m @ 4.53 g/t gold from 60m
- Follow up drilling to focus on down dip and along strike extensions to Comet East Trend as well as new targets.
- Highly prospective ground position around Comet Project greatly expanded through strategic acquisition
- Appointment of Exploration Manager to drive exploration at the Cue Project
- Cue District is the focus of renewed interest following recent discoveries at Musgrave Resources' nearby Break of Day (Starlight) Project.

Accelerate's Managing Director, Yaxi Zhan, said: "We are delighted to have returned such significant results from our maiden RC drilling program at the Comet Gold Project. The Cue region has seen renewed interest following the recent high-grade gold discoveries made by Musgrave Minerals at the Starlight Prospect to the south-west of our project, and we see great potential for further discoveries in this exciting part of the goldfields. Accordingly, we have increased our strategic ground position around Comet and are very pleased to have been able to engage Kevin Joyce as our Exploration Manager to drive our exploration campaigns and development for this area".

¹ Refer to ASX Announcement dated 14 July 2020, "Comet Gold Project Supplementary Information - Exploration review commenced of Comet Gold Project, WA".

	CONTACTS		BOARD	
Market Data ASX Code: AX8 Shares on Issue: 143M	Yaxi Zhan Managing Director Suite 4/16 Ord Street West Perth, 6005, WA	T: 08 9482 0588 E: Yaxiz@Ax8.com.au P: PO Box 938, West Perth, WA 6005	Grant Mooney Yaxi Zhan Richard Hill Deborah Ho	Non-Executive Chairman Managing Director Non-Executive Director Company Secretary



Accelerate Resources Limited (ASX: AX8; "Accelerate" and the "Company") is pleased to advise that it has received final analytical results from Reverse Circulation (RC) drilling at the Comet Gold Project, situated near Cue in Western Australia (Figure 1). Assay results have confirmed the presence of significant, high-grade, shallow gold mineralisation at the Comet East Prospect, suggesting potential to define shallow gold resources amenable to open pit mining within the Project.

Reverse Circulation (RC) drilling targeted high priority mineralised gold trends at the Antarctica and Comet East prospects (Figure 1). In total, 17 RC holes for 1,212m of drilling were completed during the program. Drilling was completed in September. All assay results have now been received.

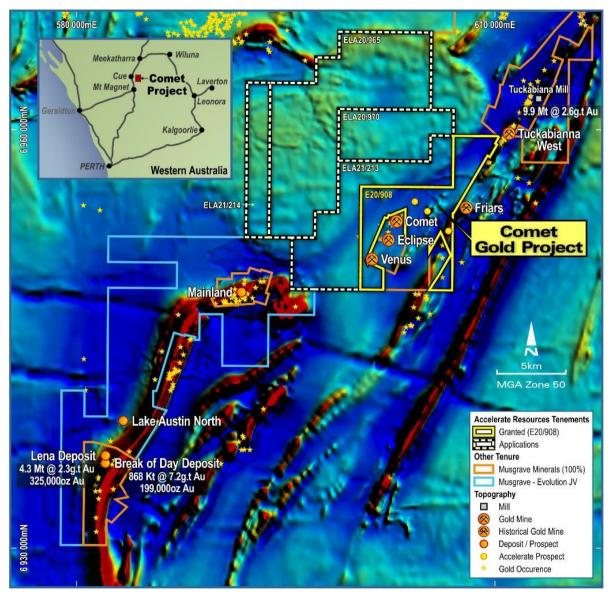


Figure 1. Comet Gold Project with expanded project area (over Magnetics)



Comet East Prospect

Comet East lies approximately one kilometre east of the Comet Mine Trend; the host structure of the Comet-Eclipse Gold Mine (see Figure 1). The Comet Mine is operated by Westgold Resources (ASX: WGX).

Previous wide-spaced shallow drilling at Comet East intersected significant gold mineralisation over 160m strike, including **4m at 7.08 g/t gold** from 27m (PRB305), and **3m at 4.53 g/t gold** from 60m (PRC269)⁽¹⁾

Accelerate drilled five shallow RC holes at Comet East in this initial phase of step out and validation drilling (Figure 2). The highly encouraging assay results received from this round of work have confirmed mineralised extensions along strike and down dip from the historical drill intersections (Figure 3). Comprehensively reported results are shown in Table 1. Significant results include;

٠	20CORC002	9m @ 3.89 g/t gold from 34m
٠	20CORC003	6m @ 1.11 g/t gold from 30m

High-grade gold occurs in quartz veined iron-rich sedimentary rocks near the contact with mafic lithologies. This is significant as this setting is analogous to other economic gold deposits elsewhere in the Cue District.

The setting and tenor of the mineralisation at Comet East suggests there is good scope to define gold resources which may be amenable to open-pit mining. In addition, the gold-prospective zone at Comet East may represent an underexplored new structural trend parallel to the adjacent Comet trend, which hosts Westgold's active gold mines in the Comet-Eclipse Gold Camp.

Planning is currently underway to develop an appropriate drilling program to further investigate the immediate prospect area and expand drill coverage to the north and south along the underexplored Comet East Trend.

¹ Refer to ASX Announcement dated 14 July 2020, "Comet Gold Project Supplementary Information - Exploration review commenced of Comet Gold Project, WA"







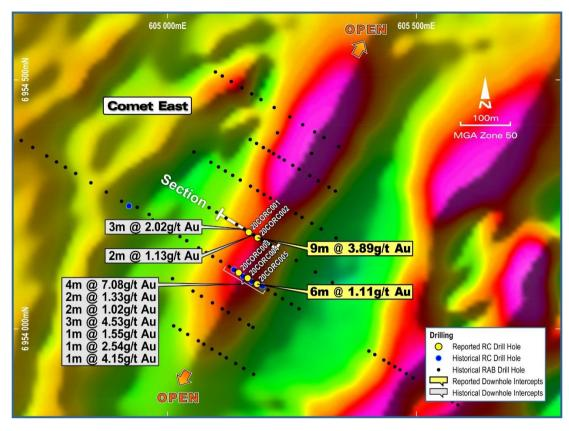


Figure 2. Comet East Prospect. Drillhole locations and significant drill intersections over magnetics.

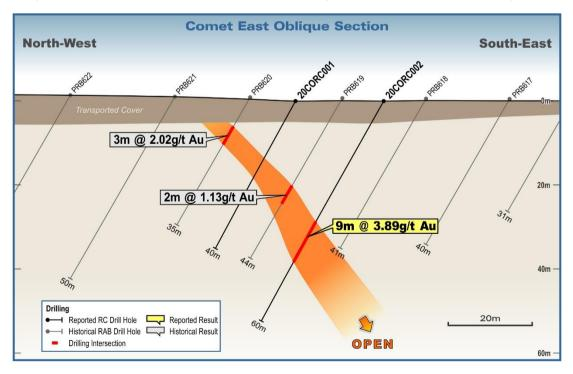


Figure 3. Comet East oblique section.



Antarctica Prospect

The **Antarctica** prospect lies on the southern extension to the Friars - Tuckabiana gold trend, near the eastern boundary of Accelerate's exploration license - E20/908 (see Figure 1).

Accelerate drilled 12 RC holes focusing on the northern portion of the Antarctica mineralised trend. Holes were located on sections nominally spaced 50 metres apart, and were designed to increase drill density and investigate grade adjacent to the high-grade gold zones intersected in the historical drilling (Figure 4).

Analytical results from the current phase of RC drilling have identified down dip extensions to mineralisation and confirm good continuity of host rocks between previous drill sections. Significant results include;

- 20CORC006 3m @ 2.23 g/t Au from 27m
 - 20CORC007 8m @ 0.53 g/t Au from 32m

RC Drilling at Antarctica has delineated a continuous zone of iron formation-hosted gold mineralisation over >350m of strike. This zone is evident as a distinct linear magnetic high in the airborne magnetic data (see Figure 4), suggesting the gold-bearing zone at Antarctica extends a further 1.3km south of the current detailed drill area and is open along strike, where it has only been partially investigated by limited, shallow, wide-spaced reconnaissance drilling.

The recent drilling will be reviewed and selected resampling undertaken prior to planning the next phase of potential step out drilling along strike at Antarctica.

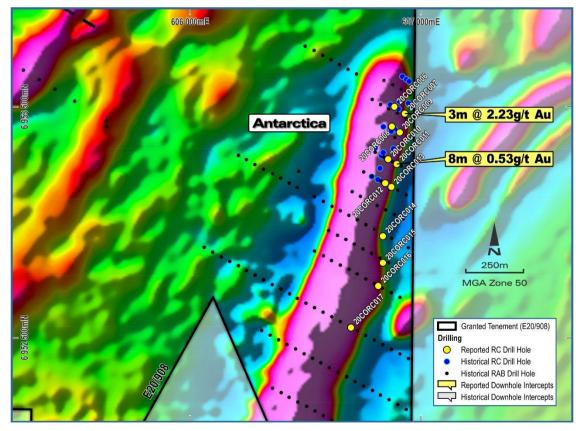


Figure 4. Antarctica Prospect. Drillhole locations and significant drill intersections over magnetics.



Comet Project Tenue Expansion

The Company is pleased to announce the acquisition of Volcanic Resources Pty Ltd, a company that holds100% interest in tenement application ELA20/965. The tenement is contiguous with the north-west portion of Accelerate's Comet Project (see Figure 1); substantially expanding the existing ground position at Cue. The Company is continuing to evaluate the geological potential as part of the broader project review.

The terms of the acquisition are as follows:

- (a) Accelerate will issue the Vendors 250,000 fully paid ordinary shares in the capital of Accelerate (Consideration Shares).
- (b) Upon the grant of the Tenement to the Company by the Western Australian Department of Mines, Industry Regulation and Safety, the Company will issue a further 500,000 fully paid ordinary shares in the capital of Accelerate (Deferred Consideration Shares).
- (c) The Vendor agrees that 50% of each of the Consideration Shares and the Deferred Consideration Shares shall be subject to a voluntary escrow for a period of 6 months commencing on the Settlement Date, and for the purpose of this clause, agrees to enter into a restriction agreement for the purpose of recording the voluntary escrow (Restriction Agreement).

In addition to this acquisition, Accelerate has further expanded the Comet project area via the low cost application of tenements ELA 21/214 and ELA 20/965 (see Figure 1). The Comet Project area has more than doubled in area in the last 3 months.

Appointment of Exploration Manager

The Company is pleased to announce the appointment of Kevin Joyce as Exploration Manager. Mr Joyce is a geologist with over 25 years' experience in successful mineral exploration and development, particularly gold, in Australia and abroad. Mr Joyce will be engaged on a consulting basis with the Company.

Forward Plan

Accelerate intends to aggressively target the discovery and definition of new gold resources through drilling at highest priority prospects at its Comet Project within the newly invigorated and rapidly developing Cue District. Planning for follow up drilling has commenced.

-ENDS-

This Announcement is authorised for release by the Board of Accelerate Resources

For Further information please contact

Yaxi Zhan Managing Director E: Yaxiz@AX8.com.au | P: +61 8 9482 0588 | W: www.AX8.com.au



Competent Persons Statement

The information in this announcement that relates to exploration results is based on information compiled by or under the supervision of Kevin Anthony Joyce. Mr Joyce is a consultant to Accelerate Resources and a Member of the Australian Institute of Geoscientists. Mr Joyce has sufficient experience which is relevant to the style of mineralisation and type of deposit under consideration and the activity he is undertaking to qualify as a Competent Person as defined in the 2012 Edition of the "Australasian Code for Reporting of Exploration Results. Mr Joyce consents to the inclusion in the report of the matters based on his information in the form and context in which it appears.

Reporting of Previous Exploration Results

This announcement includes information that relates to historical Exploration Results prepared and first disclosed under the JORC Code (2012) and extracted from the Company's previous ASX announcements, as follows:

- "Comet Gold Project Supplementary Information Exploration review commenced of Comet Gold Project, WA". 14 July 2020,
- "Exploration review commenced of Comet Gold Project, WA". 2 July 2020,

The Company confirms that it is not aware of any new information or data that materially affects the information included in the relevant market announcements. Where the information relates to Exploration Results the Company confirms that the form and context in which the competent person's findings are presented have not been materially modified from the relevant original market announcements.

Forward Looking Statements

Statements contained in this release, particularly those regarding possible or assumed future performance, costs, dividends, production levels or rates, prices, resources, reserves or potential growth of Accelerate Resources Limited, are, or may be, forward looking statements. Such statements relate to future events and expectations and, as such, involve known and unknown risks and uncertainties. Actual results and developments may differ materially from those expressed or implied by these forward-looking statements depending on a variety of factors.



Table 1. Significant analytical results from RC drilling at the Comet Gold Project. Drill intersections >0.5
g/t Au reported. All RC holes are reported.

Hole_ID	North	East	Dip	Azm	Hole Depth	From	То	Width	Au_ppm
20CORC001	6954194	605163	-61	297	40				nsa
20CORC002	6954183	605181	-60	298	60	16	20	4	0.62
and						34	43	9	3.89
20CORC003	6954113	605143	-60	297	70	30	36	6	1.11
and						46	47	1	2.63
20CORC004	6954102	605161	-60	300	80	55	56	1	0.73
20CORC005	6954090	605180	-60	301	100	74	75	1	1.54
and						84	85	1	0.63
20CORC006	6953500	606885	-60	304	80	23	24	1	0.52
and						27	30	3	2.23
20CORC007	6953470	606930	-59	303	84	32	40	8	0.53
and						48	49	1	0.68
20CORC008	6953414	606874	-60	300	54	23	24	1	1.73
20CORC009	6953389	606908	-60	306	84	78	79	1	0.54
20CORC010	6953273	606858	-60	307	78				nsa
20CORC011	6953252	606895	-61	309	114	60	64	4	0.68
20CORC012	6953169	606845	-60	307	68	47	48	1	0.52
20CORC013	6953153	606872	-60	310	60	40	44	4	0.73
and						56	60	4	0.59
20CORC014	6952940	606835	-59	303	60	38	39	1	1.28
20CORC015	6952825	606835	-60	306	60				nsa
20CORC016	6952725	606815	-60	305	60	29	30	1	0.59
20CORC017	6952545	606697	-60	306	60	48	49	1	0.6

Intersections are calculated using a 0.5 g/t Au cut-off, maximum of 2m of internal waste.

MGA94_50 Grid



JORC Code, 2012 Edition – Table 1

Section 1 - Sampling Techniques and Data

Criteria	JORC Code explanation	Commentary
Sampling techniques	 Nature and quality of sampling (eg cut channels, random chips, or specific specialised industry standard measurement tools appropriate to the minerals under investigation, such as down hole gamma sondes, or handheld XRF instruments, etc). These examples should not be taken as limiting the broad meaning of sampling. Include reference to measures taken to ensure sample representivity and the appropriate calibration of any measurement tools or systems used. Aspects of the determination of mineralisation that are Material to the Public Report. In cases where 'industry standard' work has been done this would be relatively simple (eg 'reverse circulation drilling was used to obtain 1 m samples from which 3 kg was pulverised to produce a 30 g charge for fire assay'). In other cases more explanation may be required, such as where there is coarse gold that has inherent sampling problems. Unusual commodities or mineralisation types (eg submarine nodules) may warrant disclosure of detailed information. 	 Reverse Circulation (RC) drill holes were routinely sampled at 1m intervals down the hole. Samples were collected at the drill rig using a rig-mounted Metzke[™] rotary splitter to collect a nominal 2 - 3 kg sub sample. Routine standard reference material, sample blanks, and sample duplicates were inserted/collected at every 25th sample in the sample sequence. All samples were submitted to Bureau Veritas Laboratory (Perth) for preparation and analysis for gold by 40g Fire Assay.
Drilling techniques	 Drill type (eg core, reverse circulation, open- hole hammer, rotary air blast, auger, Bangka, sonic, etc) and details (eg core diameter, triple or standard tube, depth of diamond tails, face-sampling bit or other type, whether core is oriented and if so, by what method, etc). 	 All holes were completed by reverse circulation (RC) drilling techniques. Drill bit diameter was nominally 143mm. A face sampling down hole hammer was used at all times.
Drill sample recovery	 Method of recording and assessing core and chip sample recoveries and results assessed. Measures taken to maximise sample recovery and ensure representative nature of the samples. Whether a relationship exists between sample recovery and grade and whether sample bias may have occurred due to preferential loss/gain of fine/coarse material. 	 A qualitative estimate of sample recovery was done for each sample metre collected from the drill rig. A qualitative estimate of sample weight was done to ensure consistency of sample size and to monitor sample recoveries. All material was dry when sampled. Drill sample recovery and quality is considered to be adequate for the drilling technique employed.
Logging	 Whether core and chip samples have been geologically and geotechnically logged to a level of detail to support appropriate Mineral Resource estimation, mining studies and metallurgical studies. Whether logging is qualitative or quantitative in nature. Core (or costean, channel, etc) photography. The total length and percentage of the relevant intersections logged. 	 All drill sample intervals were geologically logged by qualified Geologists. Where appropriate, geological logging recorded the abundance of specific minerals, rock types and weathering using a standardized logging system. A small sample of drill material was retained in chip trays for future reference and validation of geological logging.
Sub-sampling techniques and sample preparation	 If core, whether cut or sawn and whether quarter, half or all core taken. If non-core, whether riffled, tube sampled, rotary split, etc and whether sampled wet or dry. For all sample types, the nature, quality and appropriateness of the sample preparation technique. Quality control procedures adopted for all sub-sampling stages to maximise 	 All 1m samples were rotary split at the drill rig. Routine field sample duplicates were taken to evaluate whether samples were representative. Additional sample preparation was undertaken by Bureau Veritas laboratory. At the laboratory, samples were weighed, dried and crushed to -3mm in a Boyd crusher. The crushed sample was subsequently bulk-



Criteria	JORC Code explanation	Commentary
Quality of assay data and laboratory tests	 representivity of samples. Measures taken to ensure that the sampling is representative of the in situ material collected, including for instance results for field duplicate/second-half sampling. Whether sample sizes are appropriate to the grain size of the material being sampled. The nature, quality and appropriateness of the assaying and laboratory procedures used and whether the technique is considered partial or total. For geophysical tools, spectrometers, handheld XRF instruments, etc, the parameters used in determining the analysis including instrument make and model, reading times, calibrations factors applied and their derivation, etc. Nature of quality control procedures adopted (eg standards, blanks, duplicates, external laboratory checks) and whether acceptable 	 pulverised in a ring mill to achieve a nominal particle size of 90% passing 75um. Sample sizes and laboratory preparation techniques are considered to be appropriate for this early stage exploration and the commodity being targeted. Analysis for gold only was undertaken at Bureau Veritas by 40g Fire Assay with AAS finish to a lower detection limit of 0.01ppm. Fire assay is considered a "total" assay technique. No geophysical tools or other non-assay instrument types were used in the analyses reported. Review of routine standard reference material and sample blanks suggest there are no significant analytical bias or preparation errors in the reported analyses.
	levels of accuracy (ie lack of bias) and precision have been established.	 Results of analyses for field sample duplicates are consistent with the style of mineralisation being evaluated and considered to be representative of the geological zones which were sampled. Internal laboratory QAQC checks are reported by the laboratory. Review of the internal laboratory QAQC suggests the laboratory is performing within acceptable limits.
Verification of sampling and assaying	 The verification of significant intersections by either independent or alternative company personnel. The use of twinned holes. Documentation of primary data, data entry procedures, data verification, data storage (physical and electronic) protocols. Discuss any adjustment to assay data. 	 Drill hole data is compiled and digitally captured by geologists at the drill rig. The compiled digital data is verified and validated by the Company's consultant geologist. Twin holes were not utilized to verify results. Reported drill hole intersections are compiled by the Company's geological consultant. There were no adjustments to assay data.
Location of data points	 Accuracy and quality of surveys used to locate drill holes (collar and down-hole surveys), trenches, mine workings and other locations used in Mineral Resource estimation. Specification of the grid system used. Quality and adequacy of topographic control. 	 Drill hole collars were set out in MGA94_50 coordinates Drill hole collars were positioned using hand held GPS. Drill holes are routinely surveyed for down hole deviation at approximately 30m spaced intervals down the hole. Topography and relief is flat. A nominal 450mRL was applied to the collars. Locational accuracy at collar and down the drill hole is considered appropriate for this early stage of exploration.
Data spacing and distribution	 Data spacing for reporting of Exploration Results. Whether the data spacing and distribution is sufficient to establish the degree of geological and grade continuity appropriate for the Mineral Resource and Ore Reserve estimation procedure(s) and classifications applied. Whether sample compositing has been applied. 	 Holes were nominally drilled on 50m -100m spaced sections orientated to 300° azimuth. Hole spacing on section varies between 20m to 40m. The reported drilling has not been used to estimate any mineral resources or reserves. Sample compositing was not applied.
Orientation of data in relation to geological	 Whether the orientation of sampling achieves unbiased sampling of possible structures and the extent to which this is known, considering the deposit type. 	• Exploration is at an early stage and the true orientation of mineralisation has not been confirmed at this stage, however the current drill hole orientation is considered appropriate for



Criteria	JORC Code explanation	Commentary
structure	 If the relationship between the drilling orientation and the orientation of key mineralised structures is considered to have introduced a sampling bias, this should be assessed and reported if material. 	the regional geological setting and similar style deposits within the region.
Sample security	 The measures taken to ensure sample security. 	 Samples are stored in a locked storage area at the Toll Transport depot in Cue prior to road transport to the laboratory in Perth.
Audits or reviews	 The results of any audits or reviews of sampling techniques and data. 	There have been no external audit or review of the Company's sampling techniques or data.

Section 2 - Reporting of Exploration Results

Criteria	JORC Code explanation	Commentary
Mineral tenement and land tenure status	 Type, reference name/number, location and ownership including agreements or material issues with third parties such as joint ventures, partnerships, overriding royalties, native title interests, historical sites, wilderness or national park and environmental settings. The security of the tenure held at the time of reporting along with any known impediments to obtaining a licence to operate in the area. 	 Exploration Licence E20/908 is held 100% by Accelerate Resources Limited. The tenement is located in the Cue region of Western Australia, ~115km south-southwest of Meekatharra and 20km southeast of Cue. The project lies within the Austin Downs Pastoral Lease (N050063) in the west and the Yarraquin Pastoral Lease (N049496) in the east. A Crown Reserve (CR 16311) covers the central and wester part of the licence and the Comet mine site. The tenement falls partly within the Yugunga-Nya Peoples Native Title Claim area. There are no Registered Heritage sites identified within the licence. E20/908 was granted on 28/8/2018 with no impediments under the expedited procedure.
Exploration done by other parties	 Acknowledgment and appraisal of exploration by other parties. 	 Previous historical exploration work by other Companies includes geochemical surface sampling, mapping, airborne and surface geophysical surveys, RAB and RC drilling.
Geology	Deposit type, geological setting and style of mineralisation.	 The Comet project lies Immediately to the north and along strike of the Comet gold mine, part of the Meekatharra to Mount Magnet Greenstone belt, located at the southern end of the Tuckabianna Shear Zone. To the east of the shear zone is a sequence of mafic and ultramafic volcanic and intrusive rocks with banded iron formation that has been folded in to a syncline. To the west of the shear zone and underlying the majority of the Comet project, there is a felsic, mafic and ultramafic sequence forming an anti-form. Granitoid rocks have intruded the greenstone sequence, predominantly to the east and the west. The bedrock sequence has undergone deep weathering and much of it is covered by geologically recent superficial materials. The Tuckabianna gold deposits were mined in the late 1980s and early 1990s and are hosted primarily in a banded iron formation (BIF) sequence. The shear zone has been intruded by post tectonic granitoids, which separates the regional geology, east and west into two domains. Supracrustal sequences are exposed in an asymmetric syncline, including mafic to



Criteria	JORC Code explanation	Commentary
		ultramafic volcanic sequences and associated banded iron formation to the east. To the west, there are the felsic Eelya complex and basalt and high-Mg basalt not associated with BIF. The gold deposits occur in a complex geological setting within shear zone splays, with associated porphyry dyke intrusions, and are largely confined to BIF or rafted BIF within mylonitised mafic sequences.
Drill hole Information	 A summary of all information material to the understanding of the exploration results including a tabulation of the following information for all Material drill holes: easting and northing of the drill hole collar elevation or RL (Reduced Level – elevation above sea level in metres) of the drill hole collar dip and azimuth of the hole down hole length and interception depth hole length. If the exclusion of this information is justified on the basis that the information is not Material and this exclusion does not detract from the understanding of the report, the Competent Person should clearly explain why this is the case. 	 Reported results are summarised in Table 1 within the attached announcement. The drill holes reported in this announcement have the following parameters applied. All drill holes completed, including holes with no significant gold intersections are reported. Grid co-ordinates are MGA94_50 Collar elevation is defined as height above sea level in metres (RL). Nominally 450mRL Dip is the inclination of the hole from the horizontal. Azimuth is reported in MGA94_50 degrees as the direction toward which the hole is drilled. Down hole length of the hole is the distance from the surface to the end of the hole, as measured along the drill trace Intersection width is the down hole distance of an intersection as measured along the drill trace Hole length is the distance from the surface to the end of the surface to the end of the drill trace
Data aggregation methods	 In reporting Exploration Results, weighting averaging techniques, maximum and/or minimum grade truncations (eg cutting of high grades) and cut-off grades are usually Material and should be stated. Where aggregate intercepts incorporate short lengths of high grade results and longer lengths of low grade results, the procedure used for such aggregation should be stated and some typical examples of such aggregations should be shown in detail. The assumptions used for any reporting of metal equivalent values should be clearly stated. 	 Drill hole intersections are reported as length weighted average grade intervals. A minimum cut-off grade of 0.5 g/t Au is applied to the reported intervals. Maximum internal dilution is 2m within a reported interval. No grade top cut off has been applied. No metal equivalent reporting is used or applied.
Relationship between mineralisation widths and intercept lengths	 These relationships are particularly important in the reporting of Exploration Results. If the geometry of the mineralisation with respect to the drill hole angle is known, its nature should be reported. If it is not known and only the down hole lengths are reported, there should be a clear statement to this effect (eg 'down hole length, true width not known'). 	 Results are reported as down hole length, true width is uncertain. The general trend of gold mineralisation in the Comet – Tuckabianna area is to the North Northeast (030°). Mineralisation intersected to date appears to dip moderately to the east. RC drilling is therefore generally oriented perpendicular to the trend and dip of mineralisation. As a result, no significant orientation bias is expected from the drilling.
Diagrams	 Appropriate maps and sections (with scales) and tabulations of intercepts should be included for any significant discovery being reported These should include, but not be limited to a plan view of drill hole collar locations and appropriate sectional views. 	 Drill hole location plans are included in the attached Figures.



Criteria	JORC Code explanation	Commentary
Balanced reporting	 Where comprehensive reporting of all Exploration Results is not practicable, representative reporting of both low and high grades and/or widths should be practiced to avoid misleading reporting of Exploration Results. 	 Results have been comprehensively reported in this announcement. Drill holes completed, including holes with no significant gold intersections, are reported
Other substantive exploration data	 Other exploration data, if meaningful and material, should be reported including (but not limited to): geological observations; geophysical survey results; geochemical survey results; bulk samples – size and method of treatment; metallurgical test results; bulk density, groundwater, geotechnical and rock characteristics; potential deleterious or contaminating substances. 	There is no other exploration data which is considered material to the results reported in this announcement.
Further work	 The nature and scale of planned further work (eg tests for lateral extensions or depth extensions or large-scale step-out drilling). Diagrams clearly highlighting the areas of possible extensions, including the main geological interpretations and future drilling areas, provided this information is not commercially sensitive. 	 RC drilling where appropriate will be undertaken to follow up the results reported in this announcement.