

ASX Announcement

6 Sep 2018

ASX: AX8

Large Porphyry System Discovered at Mount Read Project

HIGHLIGHTS

- Drilling at Thomas Creek Copper-Cobalt Prospect confirms large Porphyry
 System
- Large ~13km² Aeromagnetic and Potassium Radiometric footprint
- TCDD003 intersects high grade cobalt in a broad zone of disseminated pyrite mineralisation
- TCDD003 8m at 0.11% cobalt from 299m (Including 1m at 0.57% cobalt)
- TCDD002 copper mineralisation 46m at 0.11% copper from 114m
- Further detailed Geophysics planned to refine targets for stage 2 drilling




Photo 1. TCDD001, 150.7 to 151.05m, semi-massive to massive pyrite associated with anomalous cobalt assay results; TCDD002, 100.6 to 100.8m, semi-massive pyrite associated with minor zone of anomalous copper; TCDD003, 81.1 to 81.3m, Potassic Alteration in brecciated fault zone with associated disseminated pyrite.



Accelerate Resources Limited ("Accelerate" or "the Company") is pleased to announce the discovery of a large, Copper-Cobalt Porphyry system (Figure 1) at the Thomas Creek Prospect. The discovery is based upon data from the recent Thomas Creek diamond drilling program, including analysis and interpretation of geology, geochemistry and geophysical data sets.

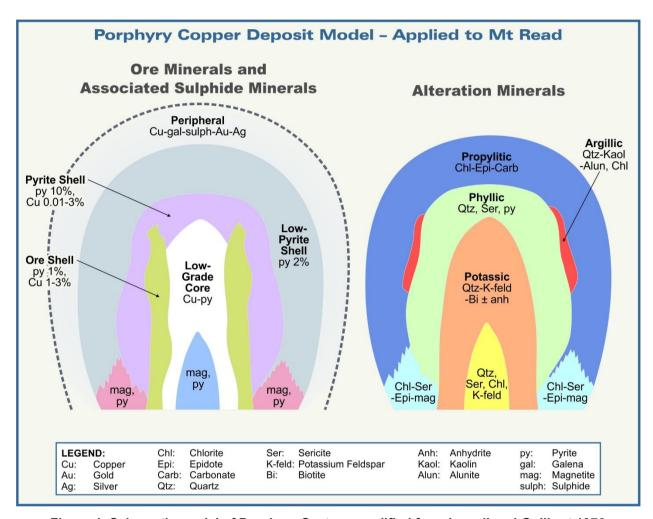


Figure 1. Schematic model of Porphyry System, modified from Lowell and Guilbert 1970

Encouraging Observations include:

- Right Location: Mt Read Project located on a corelate of the Mt Read Volcanic Belt,
 with known porphyry mineralisation in the region at Mt Lyell Cu-Au-Ag Mine
- Right Geology: Presence of multiple felsic-intermediate intrusions
- Right Geophysical Signature: Correlating aeromagnetic, radiometric and IP anomalies
- ▶ Large in Size: ~13km² Aeromagnetic footprint; ~13km² Potassium Radiometric footprint



- Right Geochemical Signature: Matches Porphyry Style Alteration Zones
 - Positive surface geochemical sampling
 - Encouraging alteration in all holes, plus zones of Proximal Potassic Alteration associated with sulphides

Porphyry style mineralization systems generate some of the largest ore deposits in the World, generally these deposits are >1,000Mt and have long mine-lives, containing >1 Mt Copper with by-products of Gold, Silver and/or Molybdenum.

All porphyry style mineralization systems have large alteration zones which generate significant accumulations of magnetite. Magnetic surveys can measure the size of these and give us an indication of their size. Thomas Creek's aeromagnetic footprint is ~13km².

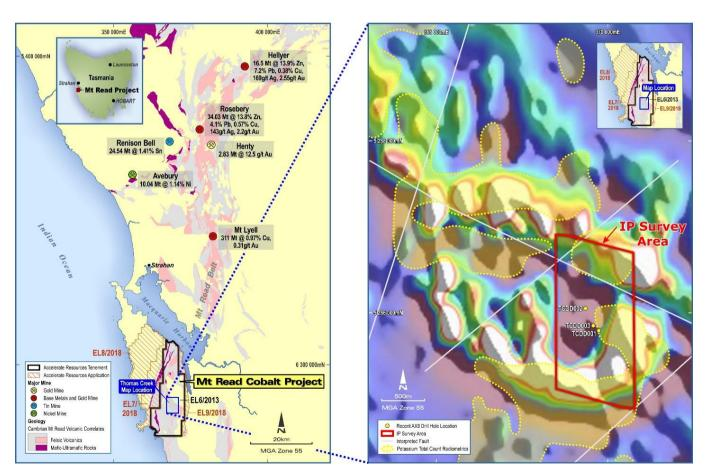


Figure 2. Thomas Creek Project location - Drilling and total count Potassium radiometrics on 1vd

RTP Aeromagnetic Imagery



The recently completed diamond drilling, comprising three holes TCDD001, TCDD002 and TCDD003, targeted a large IP chargeability anomaly located along the eastern margin of an ovoid magnetic body, below a surface copper-cobalt anomaly. (see ASX announcement 6th April 2018). (Figure 3.)

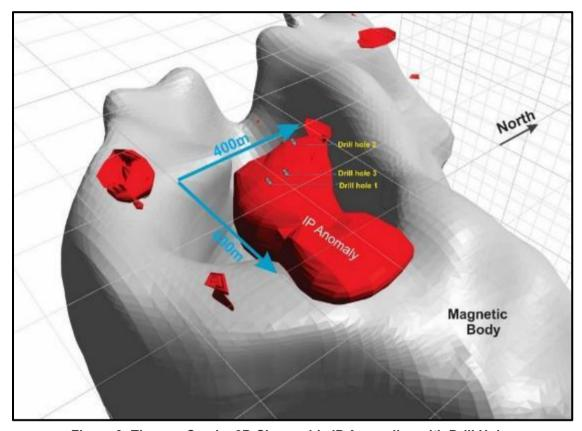


Figure 3: Thomas Creek - 3D Chargeable IP Anomalies with Drill Holes

The drilling successfully intersected a fertile porphyry system containing several felsic-intermediate intrusions associated with anomalous copper-cobalt grades. All three holes intersected the intermediate (propylitic) alteration phase associated with this style of mineralisation system. Zones of weak to moderate proximal (potassic) alteration were also seen, in some cases associated with brecciated fault zones and veinlets containing pyrite and chalcopyrite (Photo 1).

Table 1: Thomas Creek Drill Collar Details

Hole ID	East MGA94 Zone 55	North MGA94 Zone 55	AHD m	Azimuth	Dip	HQ m	NQ m	ЕОН
TCDD001	369894	5285793	219	090	-60	60.90	212.00	272.90
TCDD002	369740	5286051	214	045	-60	71.80	129.10	200.90
TCDD003	369834	5285851	214	045	-55	101.60	256.30	357.90



Table 2: Thomas Creek TCDD001 &TCDD003 Significant Drill Results

Hole ID	I	nterval (m)		Cob	alt	Copper	Cobalt
поје ји	From	То	Width	ppm	%	%	cut-off
TCDD001	150	153	3m	2323	0.23	0.09	500ppm
incl.	150	151	1m	2500	0.25	0.13	500ppm
incl.	151	152	1m	3330	0.33	0.06	500ppm
TCD001	157	158	1m	1520	0.15	0.31	500ppm
TCDD003	194	216	22m	151	0.02	0.03	100ppm
TCDD003	250	272	22m	193	0.02	0.01	100ppm
TCDD003	280	312	32m	361	0.04	0.01	100ppm
incl.	299	307	8m	1058	0.11	-	200ppm
incl.	303	304	1m	5710	0.57	0.01	500ppm

Results received from diamond drill hole TCDD003 confirms the presence of broad zones of disseminated cobalt-pyrite mineralisation associated with higher grade cores, including 32m at 0.04% cobalt from 280m in TCDD003, which includes **8m at 0.11% Cobalt** from 299m, associated with semi-massive and stringer pyrite veining, located below a surface sampling location which was sampled in 2017 and returned results including, 3,300ppm Co, 1.52% Cu and 0.59 g/t Au from saprolitic bedrock beneath peaty soil cover (see ASX announcement 14th February 2018). Similar cobalt-pyrite mineralisation was intersected in hole TCDD001, which included 3m at 0.23% cobalt from 150m in a semi-massive pyrite vein, within a zone of coarsely disseminated pyrite. (see ASX announcement 11th July 2018).

Table 3: Thomas Creek TCDD002 Significant Drill Results

Hole ID	li	nterval (m)		Copper	Copper
Hole ID	From	То	Width	%	cut-off
TCD002	114	160	46m	0.11	200ppm
incl.	131	132	1m	0.23	1000ppm
incl.	135	137	2m	0.26	1000ppm
incl.	153	155	2m	0.37	1000ppm

The anomalous copper in TCDD002, **46m @ 0.11% Cu** from 114m confirms the presence of copper inside the interpreted pyrite shell of the porphyry system.



Summary:

The encouraging results from stage one drill program which commenced in early April lead to the discovery of a **large**, **Copper-Cobalt Porphyry system**. The Board of Accelerate Resources are highly encouraged by the results. On-going detailed analysis and a systematic, programs of work will actively pursue the establishment of economic zones of mineralization within this large porphyry system.

Near-term plans are:

- Detailed airborne magnetic and geophysical surveys
- Detailed ground geophysical surveys
- Regulatory approval for additional diamond drilling

-ENDS-

For further information please contact Yaxi Zhan Managing Director

E: Yaxiz@AX8.com.au | P: +61 8 9324 2072 | W: www.AX8.com.au

Competent Person Statement:

Information in this release that relates to Exploration Results is based on information compiled by Mr Andrew Rust, who is the Exploration Manager for Accelerate Resources Limited and who is a Member of the Australian Institute of Mining and Metallurgy (AusIMM). Mr Rust has sufficient experience which is relevant to the style of mineralisation and type of deposit under consideration and to the activity being undertaken to qualify as a Competent Person as defined in the 2012 Edition of the 'Australasian Code for Reporting of Exploration Results, Mineral Resources and Ore Reserves'. Mr Rust consents to the inclusion in this release of the matters based on his information in the form and context in which it appears.

Forward Looking Statements

Statements contained in this release, particularly those regarding possible or assumed future performance, costs, dividends, production levels or rates, prices, resources, reserves or potential growth of Accelerate Resources Limited, are, or may be, forward looking statements. Such statements relate to future events and expectations and, as such, involve known and unknown risks and uncertainties. Actual results and developments may differ materially from those expressed or implied by these forward-looking statements depending on a variety of factors.



JORC Table 1

JORC Code, 2012 Edition - TABLE 1 (Section 1: Sampling Techniques and Data)

Criteria	JORC Code explanation	Commentary
Sampling techniques	 Nature and quality of sampling (eg cut channels, random chips, or specific specialised industry standard measurement tools appropriate to the minerals under investigation, such as down hole gamma sondes, or handheld XRF instruments, etc). These examples should not be taken as limiting the broad meaning of sampling. Include reference to measures taken to ensure sample representivity and the appropriate calibration of any measurement tools or systems used. Aspects of the determination of mineralisation that are Material to the Public Report. In cases where 'industry standard' work has been done this would be relatively simple (eg 'reverse circulation drilling) 	 Thomas Creek Bulk soil samples collected at base of soil/top of deeply weathered saprolitic basement, at approximately 40cm depth. Samples submitted to ALS in Adelaide and Perth for assay typically weigh 2-3kg. The analytical data reproduced was generated by ALS Minerals Laboratories using industry standard methods. All certificates of analysis for samples processed for assay were present in the reporting. HQ and NQ diamond core drilling undertaken using an LF70 helicopter portable diamond drill rig. Recovered core generally in 1.5m runs, placed into plastic core trays. HQ/NQ sized core from Hole TCDD001, TCDD002 and TCDD003 was cut utilising an Almonte Autosaw, with half core from TCDD001 sampled at 1m intervals through the primary alteration zone, 108m to 202m, and the remainder of the hole half core sampled as 2m composites, with a total of 180 samples collected from the hole. Half core from TCDD002 was sampled at 1m intervals through alteration and observed mineralised zones comprising 5m



Criteria	JORC Code explanation	Commentary
	was used to obtain 1 m samples from which 3 kg was pulverised to produce a 30 g charge for fire assay'). In other cases more explanation may be required, such as where there is coarse	to 36m, 96m to 104m and 122m to 172m. The remainder of the hole was half core sampled as 2m composites, with a total of 143 samples collected from the hole. Half core from TCDD003 was sampled at 1m intervals through the primary alteration and observed mineralised zones, 100m
	Au that has inherent sampling problems. Unusual commodities or mineralisation types (eg submarine nodules) may warrant disclosure of detailed information.	to 110m, 166m to 182m and 274m to 336m. The remainder of the hole was half core sampled as 2m composites, with a total of 220 samples collected from the hole. The 1m and 2m samples from TCDD001, TCDD002 and TCDD003 were submitted to Independent certified laboratory ALS in Perth, for ore grade gold analysis by Fire Assay (30 gram charge) with AAS finish (Au-AA25 method) and multi-element (48 element) analysis by 4-acid digest, ICP-MS (ME-MS61 method) • Core is logged and recovery noted. Core orientation by a
Drilling techniques	Drill type (eg core, reverse circulation,	 combination of spear and Orishot core orientation tool. Sulphide mineralisation as mentioned in the report is based on visual appraisal and estimation of the core and recorded in the drill log by the site geologist. HQ and NQ diamond core drilling from surface, undertaken
	open-hole hammer, rotary air blast, auger, Bangka, sonic, etc) and details (eg core diameter, triple or standard	using an LF70 helicopter portable diamond drill rig. TCDD001, HQ core from surface to 60.90m. NQ core from 60.90 to 272.90m EOH. TCDD002, HQ core from surface to



Criteria	JORC Code explanation	Commentary
Drill sample recovery	tube, depth of diamond tails, face- sampling bit or other type, whether core is oriented and if so, by what method, etc). • Method of recording and assessing core and chip sample recoveries and results assessed. • Measures taken to maximise sample recovery and ensure representative nature of the samples. • Whether a relationship exists between sample recovery and grade and whether sample bias may have occurred due to preferential loss/gain of fine/coarse material.	 71.80m. NQ core from 71.80 to 200.90m EOH. TCDD003 HQ core from surface to 101.60m. NQ core from 101.60m to 357.90m EOH. Core is oriented by a combination of spear and Orishot core orientation tool. Core recovery is calculated each run by the driller and verified by the onsite geologist during logging. Moderate core loss was recorded in the first 7m of hole TCDD001, with 64% recovery, due mostly to oxidised and friable ground. Recovery for the remainder of the hole averages 97%. Moderate core loss was recorded in the first 3m of hole TCDD002, with 57% recovery, due mostly to oxidised and friable ground. Recovery for the remainder of the hole averages 98%. Moderate core loss was recorded in the first 7.1m of hole TCDD003, with 82% recovery due mostly to oxidised and friable ground. Recovery for the remainder of the hole averages 95%. Sample recovery is checked by the site geologist. drilling using a 1.5m triple tube barrel assists in the sample recovery. No sample bias has been established. Based on the use of
		diamond drilling and the high core recovery it is assessed that no sample bias exists within the results



Criteria	JORC Code explanation	Commentary
Logging	 Whether core and chip samples have been geologically and geotechnically logged to a level of detail to support appropriate Mineral Resource estimation, mining studies and metallurgical studies. Whether logging is qualitative or quantitative in nature. Core (or costean, channel, etc) photography. The total length and percentage of the relevant intersections logged. 	 The diamond core has been geologically logged to a level of detail to be appropriate for mineral resources estimation. The logging records, lithology, mineralogy, alteration, sulphide mineralisation, weathering, colour and other appropriate features. All diamond logging is quantitative. All core trays have been photographed. All bulk soil sampling at Thomas Creek is qualitative and supports the soil geochemical data collated from historical published exploration results The entirety of holes TCDD001, TCDD002 and TCDD003 have been geologically logged to 272.90m EOH, 200.90m EOH and 357.90m EOH respectively.
Sub-sampling techniques and sample preparation	 If core, whether cut or sawn and whether quarter, half or all core taken. If non-core, whether riffled, tube sampled, rotary split, etc and whether sampled wet or dry. For all sample types, the nature, quality and appropriateness of the sample preparation technique. 	 Bulk soil sample preparation and analysis was performed by ALS laboratories in Perth and Adelaide, following industry best practice standards. HQ/NQ sized core from holes TCDD001, TCDD002 and TCDD003 was cut utilising an Almonte Autosaw, with half core sampled at 1m intervals through the primary alteration zone, 108m to 202m, and the remainder of the hole half core sampled as 2m composites, with a total of 180 samples collected from the hole. Half core from TCDD002 was sampled at 1m intervals through alteration



Criteria	JORC Code explanation	Commentary
	Quality control procedures adopted for	and observed mineralised zones comprising 5m to 36m,
	all sub-sampling stages to maximise	96m to 104m and 122m to 172m. The remainder of the
	representivity of samples.	hole was half core sampled as 2m composites, with a total
	 Measures taken to ensure that the 	of 143 samples collected from the hole. Half core from
	sampling is representative of the in situ	TCDD003 was sampled at 1m intervals through the primary
	material collected, including for instance	alteration and observed mineralised zones, 100m to 110m,
	results for field duplicate/second-half	166m to 182m and 274m to 336m. The remainder of the
	sampling.	hole was half core sampled as 2m composites, with a total
	• Whether sample sizes are appropriate to	of 220 samples collected from the hole.
	the grain size of the material being	 The 1m and 2m samples from TCDD001, TCDD002 and
	sampled.	TCDD003 were submitted to Independent certified
		laboratory ALS in Perth, for ore grade gold analysis by Fire
		Assay (30 gram charge) with AAS finish (Au-AA25 method)
		and multi-element (48 element) analysis by 4-acid digest,
		ICP-MS (ME-MS61 method)
		Diamond core sample cutting sheets prepared and checked
		by a geologist with reference to the core mark-up, to
		ensure correct sample representation.
		All diamond core samples collected from the same side of
		the core to ensure consistent, representative sampling
		 Bulk soil sampling of the top of the in-situ saprolitic
		basement ensures that the sample is representative of the
		source of the mineralisation.



Criteria	JORC Code explanation	Commentary
		 Bulk soil sample size (2-3 kg) accepted as general industry standard
Quality of assay data and laboratory tests	 The nature, quality and appropriateness of the assaying and laboratory procedures used and whether the technique is considered partial or total. For geophysical tools, spectrometers, handheld XRF instruments, etc, the parameters used in determining the analysis including instrument make and model, reading times, calibrations factors applied and their derivation, etc. Nature of quality control procedures adopted (eg standards, blanks, duplicates, external laboratory checks) and whether acceptable levels of accuracy (ie lack of bias) and precision have been established. 	 The 1m and 2m diamond half core samples from TCDD001, TCDD002 and TCDD003 were submitted to Independent certified laboratory ALS in Perth, for sample preparation, followed by ore grade gold analysis by Fire Assay (30 gram charge) with AAS finish (Au-AA25 method) and multi-element (48 element) analysis by 4-acid digest, ICP-MS (ME-MS61 method). The assaying technique is considered total. Bulk soil samples were submitted for multi-element analyses by ALS laboratories. The assaying technique is considered total. No geophysical techniques were used for determining analysis. Due to the early stage of exploration no external, additional standards, blanks or duplicates have been used. No verification or additional assaying has been undertaken to date. QC relies on the supplied laboratory report
Verification of sampling and assaying	 The verification of significant intersections by either independent or alternative company personnel. 	 Assay results and drilling data, including significant intersections has been verified by other company personnel



Criteria	JORC Code explanation	Commentary
	 The use of twinned holes. Documentation of primary data, data entry procedures, data verification, data storage (physical and electronic) protocols. Discuss any adjustment to assay data. 	 No twinned holes have been completed at present Primary drilling data, including lithology, colour, alteration, mineralisation, etc is collected using Excel templates in the field. Data from the field and assay laboratory is validated and stored into a database. Electronic data is stored on the Perth office server. Data is exported from the database for processing by a number of different software packages. All electronic data is routinely backed up. No hard copy data is retained. No adjustments were made to the assay data
Location of data points	 Accuracy and quality of surveys used to locate drill holes (collar and down-hole surveys), trenches, mine workings and other locations used in Mineral Resource estimation. Specification of the grid system used. Quality and adequacy of topographic control. 	 Drill hole collars and bulk soil sample locations were located by GPS. Expected accuracy is +/- 5m for northing and easting. The GDA94 Zone 55 datum is used as the coordinate system. Topographic Control is from DTM and GPS. Accuracy +/- 5m
Data spacing and distribution	 Data spacing for reporting of Exploration Results. 	 Collar coordinates and hole dip, azimuth and depth for Hole TCDD001, TCDD002 and TCDD003 are listed in Table 1 in the body of the report. Diamond core sampling was



Criteria	JORC Code explanation	Commentary
	 Whether the data spacing and distribution is sufficient to establish the degree of geological and grade continuity appropriate for the Mineral Resource and Ore Reserve estimation procedure(s) and classifications applied. Whether sample compositing has been applied. 	 conducted on 1m and 2m composite spacing's over the entire hole length of TCDD001, TCDD002 and TCDD003. The sample spacing and geological logging is sufficient to establish the degree of geological and grade continuity 2m sample compositing has been undertaken for the TCDD001, diamond half core over the following intervals 6m to 108m and 202m to 272.9m EOH. The primary mineralised zone was 1m sampled between 108m to 202m. 2m sample compositing has been undertaken for the TCDD002, diamond half core over the following intervals 36m to 96m, 104m to 122m and 172m to 200.9m EOH. 2m sample compositing has been undertaken for the TCDD003, diamond half core over the following intervals 8m to 100m, 110m to 166m, 182m to 274m and 336m to 357.9m EOH
Orientation of data in relation to geological structure	 Whether the orientation of sampling achieves unbiased sampling of possible structures and the extent to which this is known, considering the deposit type. If the relationship between the drilling orientation and the orientation of key 	 Unknown at this stage as the structural orientation of the mineralised zones is not fully known due to broken ground and loss of core orientation. TCDD001 was oriented to the east to cross interpreted north northeast structures. Observation of the recovered core indicates that the recorded structures are generally



Criteria	JORC Code explanation	Commentary
	mineralised structures is considered to have introduced a sampling bias, this should be assessed and reported if material.	close to perpendicular to the core axis, so it is considered that there is little sampling bias due to the hole orientation. TCDD002 and TCDD003 were oriented to the northeast, targeting the interpreted general orientation of the Chargeable IP feature. Observation of the recovered core indicates that the recorded structures cover a number of orientations, including generally close to perpendicular to the core axis, approximately 45° to the core axis and some at low angles to the core axis. Due to the broad scale nature of the recorded mineralised intersections comprising disseminated haloes associated with higher grade cores it is considered that there is little sampling bias due to the hole orientation.
Sample security	• The measures taken to ensure sample security.	 Chain of custody is managed by AX8 Resources. Drill core is stored on site, before being transported to ALS in Perth for cutting and sampling.
Audits or reviews	 The results of any audits or reviews of sampling techniques and data. 	No independent audits or reviews have been undertaken



Section 2 Reporting of Exploration Results (Criteria listed in the preceding section also apply to this section.)

Criteria	JORC Code explanation	Commentary
Mineral tenement and land tenure status	 Type, reference name/number, location and ownership including agreements or material issues with third parties such as joint ventures, partnerships, overriding royalties, native title interests, historical sites, wilderness or national park and environmental settings. The security of the tenure held at the time of reporting along with any known impediments to obtaining a licence to operate in the area. 	 Exploration Licence EL6/2013 is held 100% by Accelerate Resources Limited. The tenement occurs in the Southwest Conservation Area and is part of the Cape Sorell, Strategic Prospectivity Zone, which is protected by the Mining (strategic Prospectivity Zones) Act 1993 – An Act to ensure continuing access for mining purposes to areas of the State having high potential for mineral exploration. There is no Native Title claim over the tenement area.
Exploration done by other parties	 Acknowledgment and appraisal of exploration by other parties. 	 Previous historical exploration work by other Companies includes surface geochemistry, broad scale Pole-dipole IP, Gradient Array IP, 200m spaced VTEM and limited shallow drilling (8 holes). Modelling of the historical drilling indicates the IP targets have not been previously drill tested. For detailed description of historical work please refer to the Company's Prospectus (ASX release 12/02/2018).



Criteria	JORC Code explanation	Commentary
Geology	Deposit type, geological setting and style of mineralisation.	 Previous exploration activity at Thomas Creek by other explorers have defined a Cu-Co-Au soil geochemical anomaly associated with an aeromagnetic and ground induced polarisation (IP) geophysical anomaly suggestive of mineralisation associated with an intrusive stock into the volcanic sequence. Drilling completed by Plutonic Operations Ltd in the early 1990's confirmed anomalous Cu-Co-Au values associated with chalcopyrite bearing sulphides in alteration assemblages resulting from diorite intrusion into volcanic host rocks. The combination of volcanic and intrusive rock stratigraphic association, geochemical signature, alteration assemblages, sulphide assemblages, and geophysical expression has been used by previous explorers to draw analogies between the potential for Thomas Creek and the Mount Lyell Cu-Au deposit of western Tasmania.



Criteria	JORC Code explanation	Commentary
Drill hole Information	 A summary of all information material to the understanding of the exploration results including a tabulation of the following information for all Material drill holes: easting and northing of the drill hole collar elevation or RL (Reduced Level – elevation above sea level in metres) of the drill hole collar dip and azimuth of the hole down hole length and interception depth hole length. If the exclusion of this information is justified on the basis that the information is not Material and this exclusion does not detract from the understanding of the report, the Competent Person should clearly explain why this is the case. 	Refer to Table 1. in body of the report above, which details, Hole Number, coordinates, dip & azimuth, Hole depth, and NQ and HQ intervals.
Data aggregation methods	 In reporting Exploration Results, weighting averaging techniques, maximum and/or minimum grade truncations (eg cutting of high grades) and cut-off grades are usually Material and should be stated. 	 Standard weight averaging technique used for mineralised intercepts in holes TCDD001, TCDD002 and TCDD003. No upper cut-off applied to copper or cobalt due to moderate- low grade. 200ppm, 500ppm and 1000ppm cut-off grades have been used for cobalt and copper and are recorded in Table 2 and Table 3.



Criteria	JORC Code explanation	Commentary
	 Where aggregate intercepts incorporate short lengths of high grade results and longer lengths of low grade results, the procedure used for such aggregation should be stated and some typical examples of such aggregations should be shown in detail. The assumptions used for any reporting of metal equivalent values should be clearly stated. 	 Not applicable as aggregate intercepts are of a similar grade and do not include short lengths of high grade aggregated with longer lengths of low grade. Not applicable as metal equivalent values are not used.
Relationship between mineralisation widths and intercept lengths	 These relationships are particularly important in the reporting of Exploration Results. If the geometry of the mineralisation with respect to the drill hole angle is known, its nature should be reported. If it is not known and only the down hole lengths are reported, there should be a clear statement to this effect (eg 'down hole length, true width not known'). 	 Mineralisation widths are based on observed semi-massive pyrite and disseminated pyrite geological intervals as indicated in the text, with assay intercept lengths based on half core sampling of the diamond core. The geometry between the various mineralisation intersections and the angle of the drill holes is unknown and based on geological observation. As a result, the down hole length and true width is not known.
Diagrams	 Appropriate maps and sections (with scales) and tabulations of intercepts should be included for any significant discovery being reported These should include, but not be limited to a plan view of drill hole collar locations and appropriate sectional views. 	Drill hole collar locations are included in Table 1 within the body of the report and shown in Figure 2



Criteria	JORC Code explanation	Commentary
Balanced reporting	 Where comprehensive reporting of all Exploration Results is not practicable, representative reporting of both low and high grades and/or widths should be practiced to avoid misleading reporting of Exploration Results. 	 All cobalt results from hole TCDD001 above 500 ppm (0.05%) cut-off were reported in ASX announcement 11th July 2018. The cobalt mineralisation is directly related to the presence of semi-massive pyrite veining. All the remaining samples from hole TCDD001 are below 205 ppm (0.02%) cobalt and average 66ppm (0.007%) cobalt
Other substantive exploration data	Other exploration data, if meaningful and material, should be reported including (but not limited to): geological observations; geophysical survey results; geochemical survey results; bulk samples – size and method of treatment; metallurgical test results; bulk density, groundwater, geotechnical and rock characteristics; potential deleterious or contaminating substances.	 All relevant exploration data is discussed in the text. Please refer to the Company's Prospectus (ASX release 12/02/2018), geophysics exploration update (ASX release 23/03/2018 and 6/04/2018), drilling program updates (ASX releases 27/04/2018, 4/06/2018 and 11/7/2018) for additional background information on previous exploration activities at Thomas Creek
Further work	 The nature and scale of planned further work (eg tests for lateral extensions or depth extensions or large-scale step-out drilling). Diagrams clearly highlighting the areas of possible extensions, including the main geological interpretations and future drilling areas, provided this information is not commercially sensitive. 	 Planned future exploration involves further diamond drill testing of the IP target at Thomas Creek and further air and ground geophysical surveys.