# **ASX Announcement**

## 30 April 2018 ASX: AX8



#### 30 April 2018

#### **ASX Announcement**

#### **Market Data**

ASX Code: AX8 IPO Share Price: \$0.20 Shares on Issue: 47,620,000

#### **Board and Management**

Grant Mooney Non-Executive Chairman

Yaxi Zhan Managing Director

Andrew Haythorpe Executive Director

Terence Topping Non-Executive Director

Andy Rust Exploration Manager

Brett Tucker Company Secretary

#### Contacts

Yaxi Zhan Managing Director

Suite 1/16 Ord Street West Perth, 6005, WA

#### E: Admin@AX8.com.au

P: +61 8 9324 2072 W: www.AX8.com.au

# March Quarterly Report 2018

#### HIGHLIGHTS

- Successful ASX listing following Accelerates \$5m Initial Public Offer ("IPO")
- Diamond Drilling Program commenced at Thomas Creek copper-cobalt-gold
  prospect
- First Hole TCDD001 completed, targeting a large 400m x 600m IP target beneath a surface cobalt-copper-gold anomaly

Accelerate Resources Limited ("Accelerate" or "the Company"), an Australian focused Cobalt, Copper and Gold exploration company, is pleased to announce its first quarterly report since listing of the Company on the ASX. The listing followed a successful IPO that raised \$5m before costs. The IPO was led by GTT Ventures and received strong support in the offer which was oversubscribed.

The funds raised in the IPO are being used for exploration on the Company's100% owned Mt Read Cobalt project and 100% owned WA Gold projects.

During the quarter the Company commenced exploration at the Mount Read Cobalt project, with the focus on the Thomas Creek copper-cobalt-gold prospect.

A ground IP survey comprising 10.8 line kilometres was completed by Zonge Engineering and Research Organisation Pty Ltd at Thomas Creek during March 2018. 3D modelling of the IP survey data defined a large chargeable anomaly located along the eastern margin of an ovoid aeromagnetic body, below a surface copper-cobalt anomaly. The chargeable anomaly has a general NW- SE alignment with dimensions of approximately 400m at its widest and up to 600 metres in length. The depth to the top of the IP anomaly is approximately 100m below the surface.

A diamond drilling program comprising three holes was planned to test the IP anomaly with the drilling commencing following ground preparation. Drill hole TCDD001, 272.9m EOH, is the first of the three holes completed targeting the IP anomaly located along the eastern margin of the aeromagnetic body.

The inclined hole (-60° dip, 090° azimuth) comprising 272.9m of HQ and NQ diamond core intersected a sequence of altered andesitic lavas and volcanic breccias, crosscut by a number of late stage intrusives, including Potassium feldspar altered monzodiorites. Disseminated and minor stringers of pyrite (trace to 5%) and trace to 0.5% disseminated and minor veinlet chalcopyrite occurs within the andesites and monzodiorites in the upper 150m of the hole.



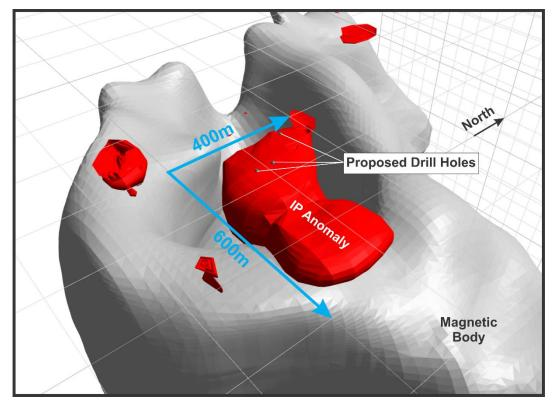


Figure 1: 3D Chargeable IP Anomalies with Proposed Drilling

The inclined hole (-60° dip, 090° azimuth) comprising 272.9m of HQ and NQ diamond core intersected a sequence of altered andesitic lavas and volcanic breccias, cross-cut by a number of late stage intrusives, including Potassium feldspar altered monzodiorites. Disseminated and minor stringers of pyrite (trace to 5%) and trace to 0.5% disseminated and minor veinlet chalcopyrite occurs within the andesites and monzodiorites in the upper 150m of the hole.



Photo 2: TCDD001 drill core from 151.1m to 154.9m



A zone of semi-massive to coarsely disseminated pyrite mineralisation, hosted by hydrothermal breccias within brecciated andesites occurs between 150.60m to 165.40m. The pyritic zones include trace amounts of chalcopyrite as stringers and veinlets. The mineralised hydrothermal breccia intervals include;

- 150.60m to 151.65m 30% semi-massive pyrite with clots up to 8mm and trace chalcopyrite veinlets
- 152.20m to 152.45m 10% semi-massive pyrite and stringers and trace chalcopyrite veinlets
- 156.90m to 157.40m 15% semi-massive pyrite with clots up to 8mm
- 164.70m to 165.40m 20% coarsely disseminated pyrite and trace chalcopyrite veinlets

Below this mineralised breccia zone, lithologies comprising altered andesitic lavas and volcanic breccias and monzodiorite intrusions continue to the end of the hole.

Pyrite and minor chalcopyrite is noted throughout the lower part of the hole, with disseminated pyrite and veinlets of pyrite (trace to 5%) and trace to disseminated and minor veinlets of chalcopyrite recorded.

#### Table 1: TCDD001 Collar Details

Hole ID	East MGA94 Zone 55	North MGA94 Zone 55	AHD m	Azimuth	Dip	HQ m	NQ m	EOH
TCDD001	369894	5285793	219	090	-60	60.90	212.00	272.90

The completion of the first hole on the Mt Read Cobalt project is a major milestone following the Company's recent admission to ASX.

The drilling program has been designed to test the IP Chargeability anomaly, which was not intersected or tested by previous explorers. Drill hole TCD001 has confirmed the IP chargeability target to be a broad zone of alteration and mineralisation which is prospective for Co-Cu-Au.

The core from TCDD001 is being prepared and marked up for cutting and sampling and will be dispatched to a registered analytical laboratory for gold and multi-element analysis.

#### **1.0 Project Overview**

#### 1.1 Tasmanian Projects

The Company's Mount Read Cobalt project is located on the Sorrell Peninsular in western Tasmania (Figure 1). The project encompasses a belt of early Cambrian to Cambrian volcanosedimentary rocks correlated with the Mount Read Volcanics (MRV) of western TasmaniaThe MRV are host to all Western Tasmania's significant base and precious metal mines and mineral occurrences, several of which have been significant producers of base metals for over 100 years.



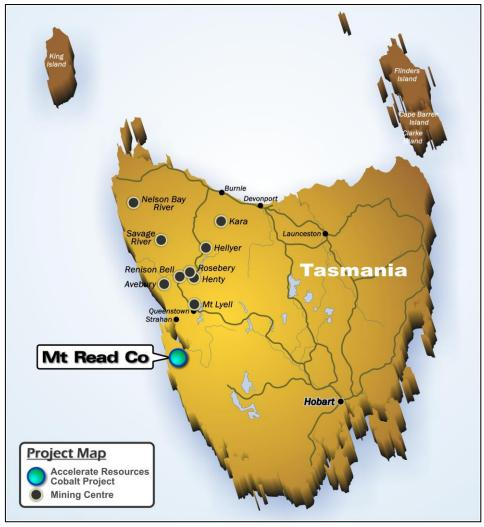


Figure 1: Accelerate's Mount Read Cobalt project location

The two main prospects comprising the Company's Mount Read Cobalt project that will be the focus of exploration activity in the first two years of operation are:

- The Thomas Creek Co-Cu-Au prospect; and
- The Henrietta Co-Ni-Cu project.

Previous exploration activity at Thomas Creek by other explorers have defined a Cu-Co-Au soil geochemical anomaly associated with an aeromagnetic and ground induced polarisation (IP) geophysical anomaly suggestive of mineralisation associated with an intrusive stock into the volcanic sequence. Drilling completed by Plutonic Operations Ltd in the early 1990's confirmed anomalous Cu-Co-Au values associated with chalcopyrite bearing sulphides in alteration assemblages resulting from diorite intrusion into volcanic host rocks.

The combination of volcanic and intrusive rock stratigraphic association, geochemical signature, alteration assemblages, sulphide assemblages, and geophysical expression has been used by previous explorers to draw analogies between the potential for Thomas Creek and the Mount Lyell Cu-Au deposit of western Tasmania.

Planned exploration at Thomas Creek will include an initial soil sampling program to expand the Cu-Co-Au anomaly. A program of ground based geophysics, primarily IP but also potentially Electromagnetics (EM) is planned to test the target area for conductors as an indication of sulphide accumulation. This will be followed by a program of diamond drilling to test the existing IP anomaly,



at depth, below the limits of current shallow drilling. Drilling will also test any additional anomalies detected by the new exploration program.

#### **1.2 West Australian Projects**

The Bulgera Gold project comprises two granted exploration licences, E52/3316 and E52/3276, covering 36.8km<sup>2</sup> over the north eastern end of the Plutonic Well Greenstone Belt, 200km north east of Meekatharra. The project contains a number of previously mined open-cut pits. Proposed exploration will include RC drilling to test for potential strike and depth extensions to the mineralisation.

The Mount Monger Gold project comprises two granted exploration licence, E25/525 and E25/565, covering 23.5km<sup>2</sup> in the Bulong district, 43km east of Kambalda and approximately 70km by road from Kalgoorlie. Proposed exploration will comprise aircore drilling to test the strike extension of gold mineralisation north of the Kiaki Soaks prospect.

The Comet Gold project comprises one exploration licence application E20/908 covering 37.2km<sup>2</sup>, located approximately 115km south southwest of Meekatharra and 20km southeast of Cue.

The Pilbara Gold project comprises one exploration licence application E46/1192 covering 31.9km<sup>2</sup>, located approximately 70km east northeast of Nullagine and 120km southeast of Marble Bar in the Pilbara region.

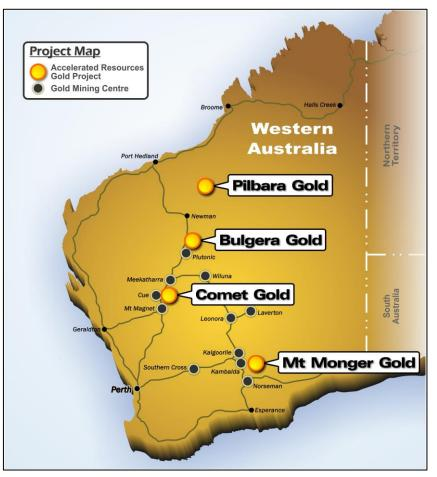


Figure 2: Accelerate Resources WA Gold Projects Location



#### **Summary and Outlook**

The company considers the Mt Read Cobalt project to be the flagship project with the potential to increase shareholders values through systematic and scientific exploration approach.

---ENDS—

For further information please contact Yaxi Zhan Managing Director E: Yaxiz@AX8.com.au | P: +61 8 9324 2072 | W: www.AX8.com.au

#### **Competent Person Statement:**

Information in this release that relates to Exploration Results is based on information compiled by Mr Andrew Rust, who is the Exploration Manager for Accelerate Resources Limited and who is a Member of the Australian Institute of Mining and Metallurgy (AusIMM). Mr Rust has sufficient experience which is relevant to the style of mineralisation and type of deposit under consideration and to the activity being undertaken to qualify as a Competent Person as defined in the 2012 Edition of the 'Australasian Code for Reporting of Exploration Results, Mineral Resources and Ore Reserves'. Mr Rust consents to the inclusion in this release of the matters based on his information in the form and context in which it appears.

#### Forward Looking Statements

Statements contained in this release, particularly those regarding possible or assumed future performance, costs, dividends, production levels or rates, prices, resources, reserves or potential growth of Accelerate Resources Limited, are, or may be, forward looking statements. Such statements relate to future events and expectations and, as such, involve known and unknown risks and uncertainties. Actual results and developments may differ materially from those expressed or implied by these forward-looking statements depending on a variety of factors.



### Appendix

In accordance with Listing Rule 5.3.3. Accelerate provides the following information in relation to its mining tenements.

#### 1. The mining tenements held at the end of the quarter and their location.

Project	Tenement Number	Status	Location	Beneficial Percentage Interest
Mt Read	EL 6/2013	Granted	Tasmania	100%
Mt Read	EL 7/2013	Granted	Tasmania	100%
Bulgera	E52/3276	Granted	Western Australia	100%
Bulgera	E52/3316	Granted	Western Australia	100%
Mount Monger	E25/525	Granted	Western Australia	100%
Mount Monger	E25/565	Granted	Western Australia	100%
Comet	E20/908	Application	Western Australia	100%
Pilbara	E46/1192	Application	Western Australia	100%

#### 2. Mining tenements acquired during the quarter and their location:

Project	Tenement Number	Status	Location	Comment
Mt Read	EL 6/2013	Granted	Tasmania	100%
Mt Read	EL 7/2013	Granted	Tasmania	100%
Bulgera	E52/3276	Granted	Western Australia	100%
Bulgera	E52/3316	Granted	Western Australia	100%
Mount Monger	E25/525	Granted	Western Australia	100%
Mount Monger	E25/565	Granted	Western Australia	100%
Comet	E20/908	Application	Western Australia	100%
Pilbara	E46/1192	Application	Western Australia	100%

#### 3. Mining tenements disposed of during the quarter and their location:

Nil



# **JORC** Table 1

#### Accelerates Mount Read Cobalt Project

#### Section 1: Sampling Techniques and Data

Criteria	JORC Code explanation	Commentary
Sampling techniques	<ul> <li>Nature and quality of sampling (eg cut channels, random chips, or specific specialised industry standard measurement tools appropriate to the minerals under investigation, such as down hole gamma sondes, or handheld XRF instruments, etc). These examples should not be taken as limiting the broad meaning of sampling.</li> <li>Include reference to measures taken to ensure sample representivity and the appropriate calibration of any measurement tools or systems used.</li> <li>Aspects of the determination of mineralisation that are Material to the Public Report.</li> <li>In cases where 'industry standard' work has been done this would be relatively simple (eg 'reverse circulation drilling was used to obtain 1 m samples from which 3 kg was pulverised to produce a 30 g charge for fire assay'). In other cases more explanation may be required, such as where there is coarse Au that has inherent sampling problems. Unusual commodities or mineralisation types (eg submarine nodules) may warrant disclosure of detailed information.</li> </ul>	<ul> <li>Drilling</li> <li>HQ and NQ diamond core drilling undertaken using an LF70 helicopter portable diamond drill rig. Recovered core generally in 1.5m runs, placed into plastic core trays. No sampling for analysis has been completed at this stage. The core is being marked up and prepared for cutting and sampling. Samples will be submitted to a registered laboratory for gold and multi-element analysis.</li> <li>Core is logged and recovery noted. Core orientation by a combination of spear and Orishot core orientation tool.</li> <li>Sulphide mineralisation as mentioned in the report is based on visual appraisal and estimation of the core and recorded in the drill log by the site geologist</li> <li>IP Survey</li> <li>The Ground IP survey at Thomas Creek was undertaken by Zonge Engineering and Research Organisation Pty Ltd ("Zonge") under the Supervision of Southern Geoscience Consultants Pty Ltd ("SGC")</li> <li>The IP Survey is 2D Dipole-Dipole design with 75m dipole length using 1-14 separation. A ZT30 amp transmitter and a GDD -16 receiver were used</li> </ul>
Drilling techniques	<ul> <li>Drill type (eg core, reverse circulation, open-hole hammer, rotary air blast, auger, Bangka, sonic, etc) and details (eg core diameter, triple or standard tube, depth of diamond tails, face- sampling bit or other type, whether core is oriented and if so, by what method, etc).</li> </ul>	<ul> <li>HQ and NQ diamond core drilling from surface, undertaken using an LF70 helicopter portable diamond drill rig. HQ core from surface to 60.90m. NQ core from 60.90 to 272.90m EOH. Core is oriented by a combination of spear and Orishot core orientation tool.</li> </ul>
Drill sample recovery	<ul> <li>Method of recording and assessing core and chip sample recoveries and results assessed.</li> <li>Measures taken to maximise sample recovery and ensure representative nature of the samples.</li> <li>Whether a relationship exists between sample recovery and grade and whether sample bias may have occurred due to preferential loss/gain of fine/coarse material.</li> </ul>	<ul> <li>Core recovery is calculated each run by the driller and verified by the onsite geologist during logging. Moderate core loss was recorded in the first 7m of hole TCDD001, with 64% recovery, due mostly to oxidised and friable ground. Recovery for the remainder of the hole averages 97%</li> <li>Sample recovery is checked by the site geologist. drilling using a 1.5m barrel assists in the sample recovery.</li> <li>No sample bias has been established as the core has not yet been sampled or submitted for analysis</li> </ul>
Logging	Whether core and chip samples have	The diamond core has been geologically logged to a



Criteria	JORC Code explanation	Commentary
Sub- sampling techniques and sample preparatio n	<ul> <li>been geologically and geotechnically logged to a level of detail to support appropriate Mineral Resource estimation, mining studies and metallurgical studies.</li> <li>Whether logging is qualitative or quantitative in nature. Core (or costean, channel, etc) photography.</li> <li>The total length and percentage of the relevant intersections logged.</li> <li>If core, whether cut or sawn and whether quarter, half or all core taken.</li> <li>If non-core, whether riffled, tube sampled, rotary split, etc and whether sampled wet or dry.</li> <li>For all sample types, the nature, quality and appropriateness of the sample preparation technique.</li> <li>Quality control procedures adopted for all sub-sampling stages to maximise representivity of samples.</li> <li>Measures taken to ensure that the sampling is representative of the in situ material collected, including for instance results for field duplicate/second-half sampling.</li> <li>Whether sample sizes are appropriate to the grain size of the material being sampled.</li> </ul>	<ul> <li>level of detail to be appropriate for mineral resources estimation. The logging records, lithology, mineralogy, alteration, sulphide mineralisation, weathering, colour and other appropriate features.</li> <li>All logging is quantitative. All core trays photographed.</li> <li>The entire TCDD001 hole has been geologically logged to 272.90m EOH</li> <li>Not applicable. Core still remains to be cut and sampled.</li> </ul>
Quality of assay data and laboratory tests	<ul> <li>The nature, quality and appropriateness of the assaying and laboratory procedures used and whether the technique is considered partial or total.</li> <li>For geophysical tools, spectrometers, handheld XRF instruments, etc, the parameters used in determining the analysis including instrument make and model, reading times, calibrations factors applied and their derivation, etc.</li> <li>Nature of quality control procedures adopted (eg standards, blanks, duplicates, external laboratory checks) and whether acceptable levels of accuracy (ie lack of bias) and precision have been established.</li> </ul>	<ul> <li>Not applicable. Core still remains to be cut and sampled.</li> <li>IP Survey <ul> <li>Pole-Dipole IP Survey Specifications. See table below;</li> </ul> </li> </ul>



Criteria	JORC Code explanation	Commentary	
		Contractor	Zonge Engineering and Research Organization (Australia) Pty Ltd
		Array	Pole-Dipole Induced Polarisation (PDIP) survey
		Line Spacing	150m N-S lines, 200m W-E lines
		<b>RX</b> Dipole Separation	100m
		TX pole spacing	100m
		Max N Separation	17
		Coordinate System	GDA 94 Z55
		Base Frequency	0.125Hz
		Total Chargeability	
		integration Time	590-1540ms
		Typical Current	2.5A
		Max Current	4A
		Min Current	1.2A
		Equipment	
		Transmitter	Zonge International GGT10
		Frequency	0.125 Hz
		Output	As above
		Max Current	As above
		Max Voltage	As above
		Current at Max Voltage	N/A
		Motor Generator	Zonge International ZMG-9
		Reciever	
		Make	GDD GRX-32 IP receiver
		Channels	32
		Sample Rate	~20ms
		Software	N/A
		receiver electrodes	porous ceramic pots filled with copper sulphate
Verificatio n of sampling and assaying	<ul> <li>The verification of significant intersections by either independent or alternative company personnel.</li> <li>The use of twinned holes.</li> <li>Documentation of primary data, data entry procedures, data verification, data storage (physical and electronic) protocols.</li> <li>Discuss any adjustment to assay data.</li> </ul>	Not applicable. C sampled.	ore still remains to be cut and
Location of data points	<ul> <li>Accuracy and quality of surveys used to locate drill holes (collar and down-hole surveys), trenches, mine workings and other locations used in Mineral Resource estimation.</li> <li>Specification of the grid system used.</li> <li>Quality and adequacy of topographic control.</li> </ul>	<ul> <li>Drilling</li> <li>Drill hole collars were located by GPS. Expected accuracy is +/- 5m for northing and easting.</li> <li>IP Survey</li> <li>The Ground IP transmitter and receiver stations we located in the field by handheld GPS (±5m accurace)</li> <li>The GDA94 Zone 55 datum is used as the</li> </ul>	
		<ul> <li>coordinate syster</li> <li>Topographic Con Accuracy +/- 5m</li> </ul>	n. trol is from DTM and GPS.

#### March 2018 Quarterly Report



Criteria	JORC Code explanation	Commentary
Data spacing and distributio n	<ul> <li>Data spacing for reporting of Exploration Results.</li> <li>Whether the data spacing and distribution is sufficient to establish the degree of geological and grade continuity appropriate for the Mineral Resource and Ore Reserve estimation procedure(s) and classifications applied.</li> <li>Whether sample compositing has been applied.</li> </ul>	<ul> <li>Drilling</li> <li>Not applicable as only one hole, TCDD001 completed to date. Collar coordinates and hole dip, azimuth and depth are listed in Table 1 in the body of the report.</li> <li>Not applicable as only one hole completed to date and the core is yet to be sampled.</li> <li>No sample compositing has been applied. Not applicable as the core is yet to be sampled</li> <li>IP Survey</li> <li>See IP Specification above for line spacings.</li> </ul>
Orientatio n of data in relation to geological structure	<ul> <li>Whether the orientation of sampling</li> <li>achieves unbiased sampling of possible structures and the extent to which this is known, considering the deposit type.</li> <li>If the relationship between the drilling orientation and the orientation of key mineralised structures is considered to have introduced a sampling bias, this should be assessed and reported if material.</li> </ul>	<ul> <li>Unknown at this stage as the core has not yet been sampled and structural orientation data is still being collected and remains to be analysed</li> <li>Not applicable as the core still remains to be cut and sampled.</li> </ul>
Sample security	The measures taken to ensure sample security.	<ul> <li>Chain of custody is managed by AX8 Resources. Drill core is stored on site, before being transported to a logging yard for cutting and sampling. Samples will be then sent to a registerd laboratory.</li> </ul>
Audits or reviews	<ul> <li>The results of any audits or reviews of sampling techniques and data.</li> </ul>	<ul> <li>No independent audits or reviews have been undertaken</li> </ul>



### Section 2 Reporting of Exploration Results (Criteria listed in the preceding section also

apply to this section.)

Criteria	JORC Code explanation	Commentary
Mineral tenement and land tenure status	<ul> <li>Type, reference name/number, location and ownership including agreements or material issues with third parties such as joint ventures, partnerships, overriding royalties, native title interests, historical sites, wilderness or national park and environmental settings.</li> <li>The security of the tenure held at the time of reporting along with any known impediments to obtaining a licence to operate in the area.</li> </ul>	<ul> <li>Exploration Licence EL7/2013 is held by Sherlock Minerals Pty Ltd, and Exploration Licence EL6/2013 is held by Thylacine Resources Pty Ltd, a 100% owned subsidiary of Sherlock Minerals.</li> <li>The tenements are subject to a Sale Agreement, whereby Accelerate Resources will acquire 100% ownership of the tenements. All sale conditions have been met and the Company is awaiting formal approval of the tenement transfer from the Minister.</li> <li>The tenements occur in the Southwest Conservation Area and is part of the Cape Sorell, Strategic Prospectivity Zone, which is protected by the Mining (strategic Prospectivity Zones) Act 1993 – An Act to ensure continuing access for mining purposes to areas of the State having high potential for mineral exploration.</li> <li>There is no Native Title claim over the tenement area.</li> </ul>
Exploration done by other parties	<ul> <li>Acknowledgment and appraisal of exploration by other parties.</li> </ul>	<ul> <li>Previous historical exploration work by other Companies includes surface geochemistry, broad scale Pole-dipole IP, Gradient Array IP, 200m spaced VTEM and limited shallow drilling (8 holes). Modelling of the historical drilling indicates the IP targets have not been drill tested. For detailed description of historical work please refer to the Company's Prospectus (ASX release 12/02/2018).</li> </ul>
Geology	<ul> <li>Deposit type, geological setting and style of mineralisation.</li> </ul>	<ul> <li>Refer to section "Tasmanian Projects Overview" in the body of the announcement</li> </ul>
Drill hole Information	<ul> <li>A summary of all information material to the understanding of the exploration results including a tabulation of the following information for all Material drill holes: <ul> <li>easting and northing of the drill hole collar</li> <li>elevation or RL (Reduced Level – elevation above sea level in metres) of the drill hole collar</li> <li>dip and azimuth of the hole</li> <li>down hole length and interception depth</li> <li>hole length.</li> </ul> </li> <li>If the exclusion of this information is justified on the basis that the information is not Material and this exclusion does not detract from the understanding of the report, the Competent Person should clearly explain why this is the case.</li> </ul>	<ul> <li>Refer to Table 1. in body of the report above, which details, Hole Number, coordinates, dip &amp; azimuth, Hole depth, and NQ and HQ intervals.</li> </ul>



Criteria	JORC Code explanation	Commentary
Data aggregation methods	<ul> <li>In reporting Exploration Results, weighting averaging techniques, maximum and/or minimum grade truncations (eg cutting of high grades) and cut-off grades are usually Material and should be stated.</li> <li>Where aggregate intercepts incorporate short lengths of high grade results and longer lengths of low grade results, the procedure used for such aggregation should be stated and some typical examples of such aggregations should be shown in detail.</li> <li>The assumptions used for any reporting of metal equivalent values should be clearly stated.</li> </ul>	<ul> <li>Not applicable as the core still remains to be cut and sampled and no analytical results are reported</li> </ul>
Relationship between mineralisatio n widths and intercept lengths	<ul> <li>These relationships are particularly important in the reporting of Exploration Results.</li> <li>If the geometry of the mineralisation with respect to the drill hole angle is known, its nature should be reported.</li> <li>If it is not known and only the down hole lengths are reported, there should be a clear statement to this effect (eg 'down hole length, true width not known').</li> </ul>	<ul> <li>Not applicable as the core still remains to be cut and sampled and no analytical results are reported</li> </ul>
Diagrams	<ul> <li>Appropriate maps and sections (with scales) and tabulations of intercepts should be included for any significant discovery being reported These should include, but not be limited to a plan view of drill hole collar locations and appropriate sectional views.</li> </ul>	<ul> <li>Drilling</li> <li>Not applicable as the core still remains to be cut and sampled and no analytical results are reported.</li> <li>IP Survey</li> <li>Refer to Figures in the body of the report</li> </ul>
Balanced reporting	Where comprehensive reporting of all Exploration Results is not practicable, representative reporting of both low and high grades and/or widths should be practiced to avoid misleading reporting of Exploration Results.	<ul> <li>Not applicable as the core still remains to be cut and sampled and no analytical results are reported</li> </ul>
Other substantive exploration data	Other exploration data, if meaningful and material, should be reported including (but not limited to): geological observations; geophysical survey results; geochemical survey results; bulk samples – size and method of treatment; metallurgical test results; bulk density, groundwater, geotechnical and rock characteristics; potential deleterious or contaminating substances.	All relevant exploration data is discussed in the text. Please refer to the Company's Prospectus (ASX release 12/02/2018) for additional background information on previous exploration activities at Thomas Creek
Further work	<ul> <li>The nature and scale of planned further work (eg tests for lateral extensions or depth extensions or large-scale step-out drilling).</li> <li>Diagrams clearly highlighting the areas of possible extensions, including the main geological interpretations and future drilling areas, provided this information is not commercially sensitive.</li> </ul>	<ul> <li>Planned future exploration involves further diamond drill testing of the IP target at Thomas Creek as described in the body of the text.</li> </ul>